

Henrietta & Goolagan's Creek & self-guided walks (see maps over).

Go back towards Innisfail, take South Johnstone turnoff on right and take a scenic drive along Henderson Drive to Wangan, then Innisfail or you can turn right to visit **Paronella Park**.

beautiful rainforest to Falls. ¥ Returning, turn right to The Golden Hole Recreational Area. Shelter, toilets provided at this large, deep





HOLIDAY VILLAGE/VAN PARK

9 Elizabeth St, Flying Fish Point Ph: 4061 2180

FISH, BAIT & SEAFOOD 3

4063 2322 L51, Mourilyan Harbour Rd, Mourilya

KURRIMINE BEACH

HOTEL / MOTEL / UNITS

Kurrimine Beach Motel

Email: kurriminebeachmotel@hotmail.com

Hawthorne Dr, Kurrimine Bch

Kurrimine Beach Holiday Park

QCWA Kurrimine Beach Holiday Units

Cnr Esplanade & Bramble Sts, Kurrimine Bch

Self Contained Cabins, Caravan & Tent Sites

Timms Seafood

For all your

Bait and Ice

Open for Breakfast, Lunch, Dinners 7 Days/Nights

King Reef Resort Hotel Jacobs Rd, Kurrimine Bch Ph: 4065 6144 Fax: 4065 6172 Email: info@kingreef.com.au AAA rated: ★★★★Cabins, ★★★+Caravan Park



i TOURIST INFORMATION ?

Visitor Information Centres

Canecutter Way Bruce Highway Innisfail Ph: 4061 4361 Web: www.canecutterway.com.au Innisfail **Bruce Highway Mourilyan**

Web: www.missionbeachtourism.com

Ph: 4068 7099





¥ Driving to Cairns on Bruce H'way, turn left at Palmerston H'way turnoff (4 km). Drive approx. 30 kms to Wooroonooran Nat. Park. This park has much to offer. Vantage points along the highway (Crawford's Lookout) give views of the Johnstone River Gorge. There are many picnic and swimming spots such as

¥ Driving north to Cairns turn off & drive 8 km to Josephine Falls carpark. This is the starting point for Broken Nose & the Summit treks (see Walking Track maps over). Take picnic lunch, 10 min. walk through

Burdekin River

National Parks

CASSOWARY

Part of COAST



INGHAM

Jourama Falls

Hidden Valley

Halifax Bay

Crystal Creek 65kms to Townsville

To

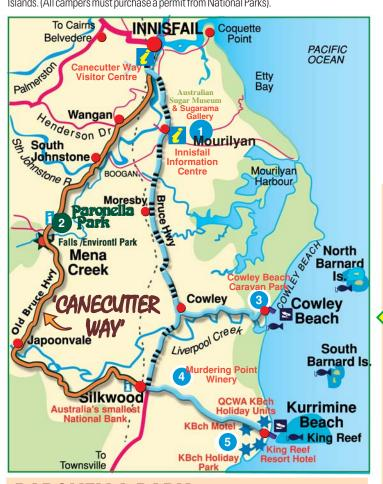


You can spend 2 days or more visiting all the wonderful spots on this map. On your way to or from Cairns, take turnoff at **Babinda** to the **Boulders** (see maps over).

Coconut-fringed **Bramston Beach** is just 13 km from the highway (turnoff just south of Miriwinni). Have lunch or swim. Returning (6 km), take turnoff to **Eubenangee Swamp N.P**. Follow walking track to Lookout (remember insect repellent). After walk, continue south past historic **Garradunga Hotel.** Follow Old Bruce Hwy and signs around to left to Flying Fish Point/Innisfail (alternate route). Continue to the **Coconuts** (turnoff to right to view the mouth of the river) and **Flying Fish Point** ramp and panoramic Lookout, Flying Fish Point Van Park for beachside accommodation. or the

popular Seaside Cafe then on to secluded Ella Bay N.P & beach. Overnight camping & facilities are provided.

From Innisfail, drive south on Bruce H'way (1 km) and at Townsville turn off, drive straight ahead along the Canecutter Way to South Johnstone (8 km), Mena Creek and Paronella Park (17 km), a must see destination, needing to be seen to be believed (allow 2 hrs). Historic buildings, guided tours, rainforest walks, tropical gardens & picnic area. Drive and enjoy the wonderful scenery, to **Silkwood**, home of Australia's smallest National Bank, and on to Kurrimine Beach, where King Reef is just 100 metres off shore. Returning to Innisfail via Bruce Hway, turn right to **Cowley Beach**- where a stunning beachfront **Caravan Park** & boat ramp awaits you. View or visit the uninhabited Barnard Islands. (All campers must purchase a permit from National Parks).



PARONELLA PARK - CANECUTTER WAY

SILKWOOD - KURRIMINE BEACH - COWLEY BCH

PORT HINCHINBROOK & ISLAND RESORTS

Port Hinchinbrook Resort & Marina Port Hinchinbrook (See BACK COVER AD) Ph: 4066 2000 website: www.porthinchinbrook.com.au Fax: 4066 4022 Port Hinchinbrook Accom

Port Hinchinbrook (See BACK COVER AD) Ph: 4066 2250 website: www.inspirationresort.com.au Fax: 4066 2270 **Hinchinbrook Island Resort**

Ph: 4066 8270 Located at Cape Richards website: www.hinchinbrookresort.com.au Fax: 4066 8271 Total relaxation at this secluded award-winning eco-resort.

FERRY, CRUISE & BOAT CHARTERS

Hinchinbrook Island Ferries

Port Hinchinbrook Marina, Cardwell Ph: 4066 8270 vebsite: www.hinchinbrookferries.com.au Fax: 4066 8271 Day Cruise or Hinchinbrook Is Camper Transfers



COOUETTE POINT - AUSTRALIAN SUGAR MUSEUM **ETTY BAY - MOURILYAN HARBOUR**

Refer to **Town Map**. At The Canecutter Statue, cross Jubilee Bridge.

Travel east along the Corso along south bank of river, follow road through East Innisfail out to **Coquette Point**. Take in breathtaking views then returning, turn south along Mourilyan Road. Continue until Mourilyan (8 km). Stop at the Australian Sugar Industry Museum and the Sugarama Gallery and experience the drama and heritage of the Sugar industry. Take next left turn to **Etty Bay**, follow sign left (13 km) & go for swims & a picnic lunch under large shady trees that line this charming beach.

Driving back, take turn on left & go to Mourilyan Sugar Terminal (7 km). You can view **Mourilyan** Harbour or pick up your bait & ice and go fishing & crabbing. Visit the coral beaches of Barnard **Islands** (N.P. permits required) or Olive Rock for great fishing.

CARAVAN PARK

3 Cowley Beach Caravan Park & Kiosk Bambarook Rd, Cowley Bch ¥ Ph: 4065 Ph: 4065 4806 Fax: 4065 4918



CANECUTTER WAY

TOURIST ATTRACTIONS

Paronella Park (See AD) Old Bruce H'way, Mena Ck ¥ Ph: 4065 3225 Vebsite: www.paronellapark.com.au Email: info@paronellapark.com.au Jourism \ Your admission includes: ¥ The Darkness Falls Tour ¥ The Dream Continues Tour ¥ Botanical Walk Indigenous Cultural Experience 🛛 ¥ Bushtucker Tour ¥ CAFE ¥ LOCAL ARTS & CRAFTS ¥ CAMPING & CARA VAN PARK www.paronellapark.com.au PH: (07) 4065 3225

WINERY

4 Murdering Point Winery 161 Murdering Pt Rd, Silkwood East Ph: 4065 2327 Email: info@murderingpointwinery.com.au



161 Murdering Point Road, Silkwood Ea Ph: 07 4065 2327 Fax: 07 4065 2247 Web: www.murderingpointwinery.c 161 Murdering Point Road, Silkwood East, Queensland Discover ... Pristine rainforests, unrivalled fishing, the Great Barrier Reef, calm water cruising, spectacular walking trails, crocodile spotting, Australia's largest



Your gateway to an unforgettable adventure... Port Hinchinbrook Resort offers spacious cabins overlooking a picturesque marina and Hinchinbrook Island, putting you right on the doorstep of one of the world's most pristine natural environments. Resort facilities include a waterfront restaurant, 25m free-form pool, tennis courts plus boat and bike hire.

Call to book your Hinchinbrook holiday ph 07 4066 2000

mangrove forest, dugongs and marine life...


resort@porthinchinbrook.com.au www.porthinchinbrook.com.au Located on the Bruce highway, 1km south of Cardwell, (halfway between Townsville and Cairns)



Published by Graphically Speaking, 21 Moriarty St, Innisfail Q 4860. Ph: (07) 4061 6105 Fax: (07) 4061 1786 Website: www.gspeak.com.au

BRAMSTON, COWLEY & KURRIMINE BEACHES, CANECUTTER WAY, PORT HINCHINBROOK & ISLAND

INNISFAIL AND MISSION BEACH



Drive Maps & Walking Guides



beaches & cool green rainforest with many islands dotting the horizon and many bush walks within the national parks, state forests or World Heritage areas.

The twelve islands of the Family Group and the Great Barrier Reef are within easy access by boat. Dunk Island, the father of the group is also accessible by ferry, water taxi or jet ski.



ACCOMMODATION

RAINFOREST RETREAT

Sanctuary Retreat (See AD)

72 Holt Rd Bingil Bay Fax: 4088 6071 Ph: 4088 6064 email: seek@sanctuaryatmission.com Unique Rainforest Eco-Lodge www.sanctuaryretreat.com.au

RESORTS

Castaways on the Beach Resort (See AD) Seaview St MsnBh Fax: 4068 7429 ¥Ph 4068 7444 web: www.castaways.com.au ¥ email: info@castaway.com.au

Comfort Resort Mission Beach

Wongaling Bch Rd, Mission Bch ¥ Ph: 4088 8288 Fax: 4088 8299 Toll free: 1800 079 024 web: www.missionbeachresort.com \(\neg \) email: mbresort@bigpond.com Friendly, affordable in rainforest setting with 4 pools

HOLIDAY VILLAGE/VAN PARK

Mission Beach Hideaway Holiday Village Ph: 4068 7104 Norter Prom, Mission Bch *(See AD)*

August Moon Caravan Park

Bruce H'way, Innisfail Ph: 4063 2211 email: augustmoonvanpark@bigpond.com Fax: 4063 2294 Quiet, friendly, shaded, ens te cabins, pool, BBQ ★★★☆

Flying Fish Point Tourist Park (See AD) Elizabeth St, Flying Fish Point, I fail Ph: 4061 3131 Fax: 4061 8533

Mango Tree Tourist Park

Adj. Bruce H'way ¥ 6 Couche St, Innisfail ¥ Ph: 4061 1656 Fax: 4061 4656 email: info@mangotreepark.com.au Shady drive thru sites, Campers Kitchen, free BBQ, Pool & E/s cabins on banks of Sth Johnstone River. RACQ ★★★☆ BIG 4 & Q PARK

RiverDrive Van Park (See AD) 7 River Ave. Bruce Hwy (Sth), Innisfail ¥ Ph: 4061 2515 Shady walk to town, FREE BBQs, Right on River,★★★

HOTEL/MOTEL/APARTMENTS

Barrier Reef Motel (See AD)

Bruce Hwy South, Innisfail ¥ Ph: 4061 4988 website: www.barrierreefmotel.com.au Fax: 4061 2896 Air conditioned units, restaurant & bar, RACQ ★★★☆

REAL ESTATE AGENT

(See AD) **A&A Realty** 4 70 Edith St, Innisfail website: www.aarealtv.net

Ph: 4061 1466 Fax: 4061 4967

CAFE/RESTAURANT 1 TOURIST INFORMATION

Canecutter Way Visitor Centre

Bruce Hwy, Innisfail Ph: 4061 4361 Fax: 4061 4391 www.canecutterway.com.au Innisfail Information Centre Ph: 4063 2655

Bruce Hwy at Mourilyan email: info@innisfailtourism.com.au Fax: 4063 2044 Mission Beach Visitor Centre

Porters Prom, Mission Bch ¥ Ph: 4068 7099 email: info@missionbeachtourism.com **Get away from the everyday!** Fax: 4068 7066







www.barrierreefmotel.com.au

ROTHNIE'S **PHARMACY** George Kotzas, Ph.C., M.P.S.

YOUR FAMILY CHEMIST

 Ted Lapidus Guerlain • Elizabeth Arden • Lagerfeld Nina Ricci Tabac Cyclax Azzaro

• Pierre Cardin • Yardley Innoxa **60 EDITH ST, I'FAIL** A/h: 4061 2038 Tel: 40**61 1163**

Innisfail Camera Supplies & Fotofast

48 Edith St, Innisfail ¥ Ph: 4061 3275 1 Stop Digital Prinitng and Camera Shop- 1 hr photos Rothnie's Pharmacy (See AD)

60 Edith St, Innisfail ¥ Ph: 4061 1163


Bedrock Cafe

Bruce Hwy, I'fail; Opp. the Crown Hotel; 4061 2522 Fish, Chips 'n' Burgers; Dine-in or Take-Away.

Flying Fish Point Seaside Cafe Elizabeth St, Flying Fish Point Ph: 4061 2180

Roscoe s Piazza 3B Ernest St (Bruce Hwy), I'fail; Ph: 4061 6888 Specialising in Seafood, Italian food & Cappuccino

Breakfast, Lunch, Dinner, Great Coffees 7 Days/Nights



FISH & SEAFOOD

Class Seafood

51 Fitzgerald Esp Innisfail

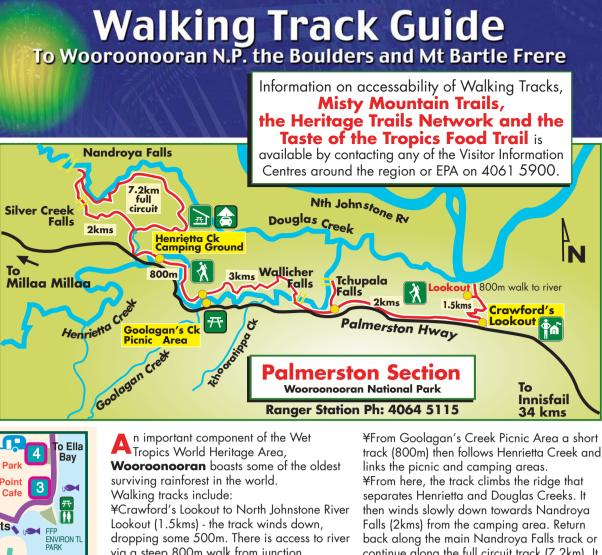
Innisfail Fish Depot

Fitzgerald Esp. Innisfail ¥ Ph: (07) 4061 1579 Seafood wholesalers & retailers-fish, crabs, bugs, prawns

R E Timms Seafood

Incorporating Mourilyan Hbr Boat Hire & Storage L51, Mourilyan Harbour Rd Ph: (07) 4063 2322 Fax: (07) 4063 2876 Mob: 0408 133 468









via a steep 800m walk from junction. continue along the full circuit track (7.2km). It **¥**Crawford's Lookout along Highway to the then skirts a steep hillside before rejoining the main track about 1km from the camping area. entrance to Tchupala Falls (2kms). ¥From here the track leads either to Tchupala Camping permits can be obtained from the Falls or to spectacular Wallicher Falls

Babinda Creek has

claimed many lives.

KEEP TO WALKING

TRACKS.

Only 8 kilometres

from the Babinda

turnoff beneath the

foothills of Mt.

Bartle Frere, lie the

beautiful Boulders

which is the starting

point for several

excellent bushwalks.

These include:

Devil's Pool Walk to

the Boulders

Lookout (100m);

Devil's Pool Lookout

(470m) and onto

self-registration station at the camping area. **¥**Continue to Goolagan s Ck Picnic Area (3kms) Walk for half an hour or more, then turn The 'Boulders' Wildland Park **EXTREME DANGER**



At 1622 metres, Mt. Bartle Frere is Queensland's highest peak. Distance to the Summit is approximately 7.5 kilometres. The descent. When Bobbin Bobbin Falls can be trail is unformed and very steep in some south of Miriwinni) on the Bruce Highway. The day so the hike is best undertaken over 2 days. park entrance is 8 kilometres from the turnoff. SAFETY FOR HIKERS . From the parking area you will make a steep Before departing for this hike please ensure you:gradual climb coming to Big Rock Camp. You - seek local info from Ranger Station; can either climb to spectacular Broken Nose - have correct maps and compass; or continue, to pass over numerous granite boulders, and on to the Summit. From the Summit, you can return to your starting point or continue to the other side (15 kilometres total length).

The trail descends to Top Western Camp and North West Peak. The next 5 kilometres is a steep heard, the exit is only 2 kilometres away. places. Keep to marked trail as it is easy to A camping permit is required & is available from get lost in dense rainforest. Access to the trail self-registration stands at the trail ends. Only the is at the turnoff to Josephine Falls (2 kilometres fittest bushwalkers can cover this distance in one

- have adequate food, water, clothing suitable for wet & cold conditions;

- give details of proposed trip to a responsible

- take a fuel stove, no fires permitted.